

# ACCOUNTING FOR LARGE-SCALE CIRCULATION EFFECTS ON EXTREME PRECIPITATION

Richard P. Allanr.p.allan@reading.ac.uk@rpallanukChunlei Liu (Guangdong Ocean University); Stephen Blenkinsop, Hayley Fowler (Newcastle)



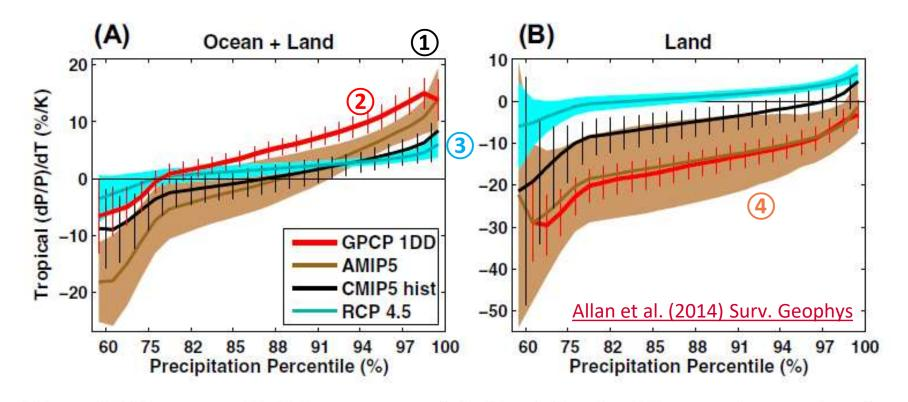
Copyright University of Reading

1

#### **THOUGHTS ON REGIME EFFECTS ON SCALING**



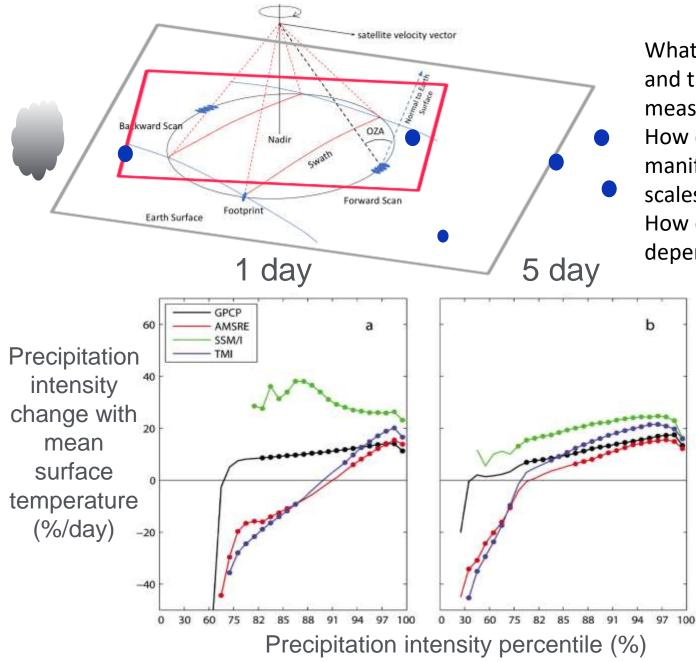
- Unexpected rise in extreme precipitation scaling can be caused by a shift in rain type, e.g. <u>Haerter & Berg 2009 Nature Geosci.</u>; <u>Molnar et al. 2015 HESS; Prein et al. 2017 Nat. Clim.</u>
- Latent heating can plausibly intensify cloud system (e.g. <u>Berg et al. 2013 Nat. Geosci</u>; <u>Nie et al. 2018 PNAS</u>; <u>Li et al. 2019 GRL</u>; <u>Pendergrass et al. 2019 GRL</u>) yet suppress convection at larger space & time scales (<u>Loriaux et al. 2017 J. Clim</u>: <u>Tandon et al. 2018 GRL</u>;)
- For scaling to be relevant to climate change need to remove non-climate weather/seasonal variability. Hottest T over land only possible with dry prior conditions? Less stable?
- Extreme rainfall increasingly unusual for hottest temperatures. Negative scalings for hottest conditions can reflect this but thresholds not relevant for climate change (e.g. <u>Roderick et al. (2019) GRL; Neelin et al. (2017) PNAS; Prein et al. 2017 Nat. Clim.</u>)
- At monthly scale, less cloud/rain can lead to hotter conditions over many tropical land regions (<u>Trenberth & Shea (2005) GRL</u>). Shorter duration events reduce this effect (conditioning on wetter events)
- Scaling with T<sub>dew</sub> better as it reduces regime effects (<u>Ali et al. 2018 GRL</u>; <u>Barbero et al. 2018</u>
  <u>WCE</u>; <u>Lenderink et al. 2011 HESS</u>, <u>2017 J. Cim</u>; <u>Wasko et al. (2018) ERL</u>) but still T<sub>dew</sub>=25°C could reflect humid 26°C or dry 32°C where more difficult for convection access moisture?
- Condition on dynamical regime (difficult) or look at trends (but big aerosol forcing change, data record length?) or by statistically sampling entire large-scale circulation & scaling with tropical/global temperature (<u>Pendergrass & Hartmann 2014 J. Clim; Allan & Soden 2008)?</u>



- 1 More positve dP/dT for heavier percentiles
- 2 More positive observed sensitivity over ocean

 $\bigcirc$  More moderate sensitivity to climate change partly as additional CO<sub>2</sub> atmospheric heating supresses total (global) rainfall e.g. <u>Allan & Soden (2008)</u>

4 Negative land dP/dT as more rain during cool La Niña so interannual dP/dT not good direct proxy for climate change, especially over land but may be good indirect proxy and indicator of model diversity e.g. <u>O'Gorman (2012)</u>



What is the effective space and time scale of the measurement?

How do storms and manifest across these scales?

How do drivers of change depend on these scales?

Diagnosed intensity response between datasets (tropical oceans)

> <u>Liu & Allan</u> (2012) JGR

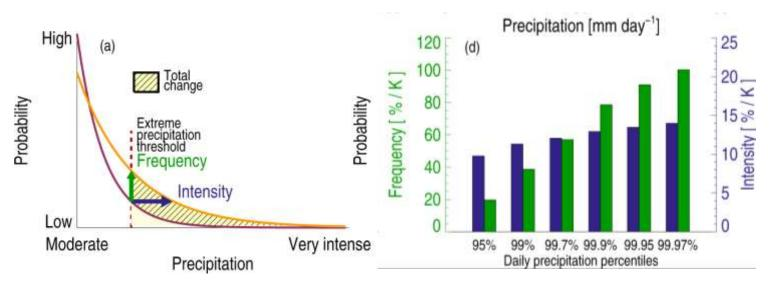
LIMITLESS POTENTIAL | LIMITLESS OPPORTUNITIES | LIMITLESS IMPACT

#### **THOUGHT ON FREQUENCY VS INTENSITY**

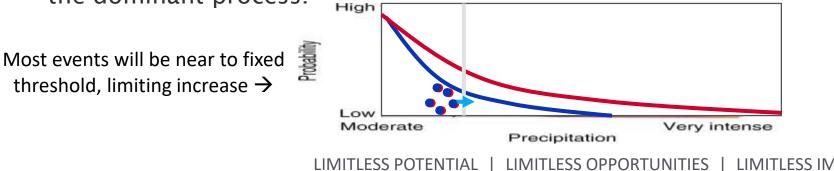


5

LIMITLESS IMPACT



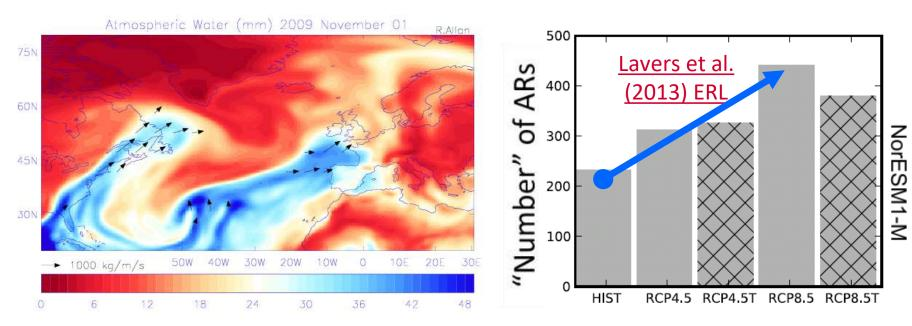
- Myhre et al. (2019) Sci. Adv.: Increases in rainfall above a fixed intensity threshold determined mostly by increases in frequency?
- BUT less severe precipitation events intensifying above the • threshold and intensification of heavy rainfall in weather events is the dominant process.



LIMITLESS POTENTIAL

# ATMOSPHERIC PRECURSORS TO HEAVY RAINFALL & FLOODING





- UK winter flooding linked to Atmospheric Rivers e.g. Cumbria November 2009 (<u>Lavers</u> <u>et al. 2011 GRL</u>), building on extensive research on ARs in USA & elsewhere
- ARs will strengthen thermodynamically (rather than increase in "number"). What about dynamical intensity/location/orientation?
- Zhang et al. (2019) GRL: Enhanced latent heat release can invigorate the parent storm
- Are ARs diagnostic "snail trails" of moisture convergence ahead of the storm? <u>Dacre</u> <u>et al. (2019) J. Hydromet</u> show moisture ingested ahead of storm in centred view

## **ATMOSPHERIC PRECURSORS TO** HEAVIEST 3HR SUMMER EVENT

60N

50N

40N

30N

20N

-1

10E

-0.5

0

0.5

- Heaviest observed events associated with northward transport of warm, moist airmass e.g. "Spanish Plume"
- Geopotential height anomalies near Newfoundland 5-10 days prior (blocking) Allan et al. (2020) Int. J Clim.

60N

55N

50N

45N

g

30W

20W

-2

t-ody

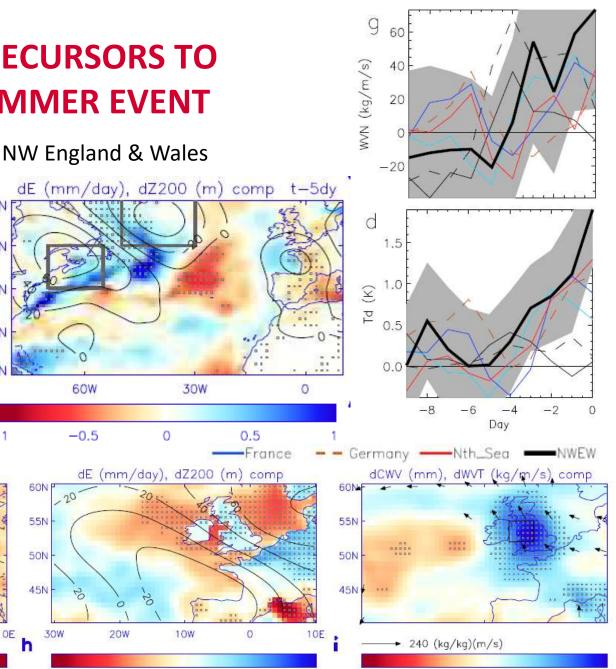
dTd (K), dPMSL (hPa) comp

10W

0

0

2



## **ATMOSPHERIC PRECURSORS TO** HEAVIEST 3HR SUMMER EVENT

55N

50N

45N

30W

20W

-0.5

10W

0

0

0.5

10E **Q** 

- Heaviest observed events associated with northward transport of warm, moist airmass e.g. "Spanish Plume"
- Geopotential height anomalies near Newfoundland 5-10 days prior (blocking) Allan et al. (2020) Int. J Clim.

dTd (K), dPMSL (hPa) comp

10W

0

20W

-2

0

2

60N

55N

50N

45N

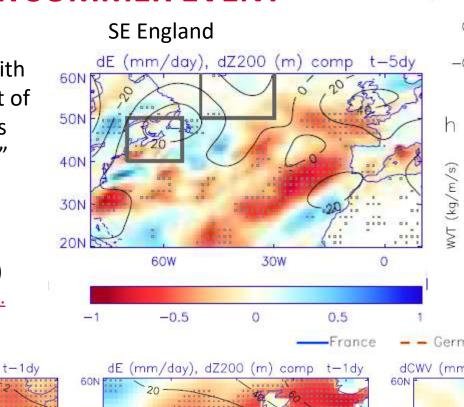
30W

-4

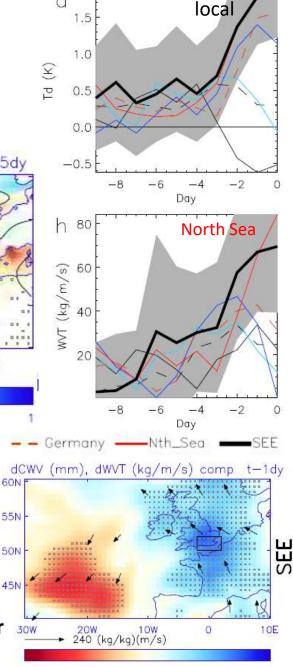
25 events

Top

р



10E **Г** 

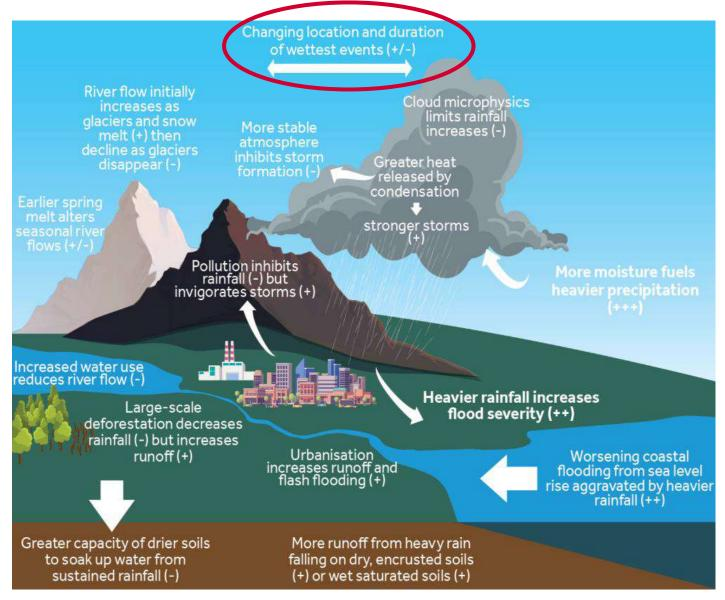


C

#### **MULTIPLE PROCESSES DRIVING FLOODING**



9



LIMITLESS POTENTIAL | LIMITLESS OPPORTUNITIES | LIMITLESS IMPACT

## **CIRCULATION CHANGE**

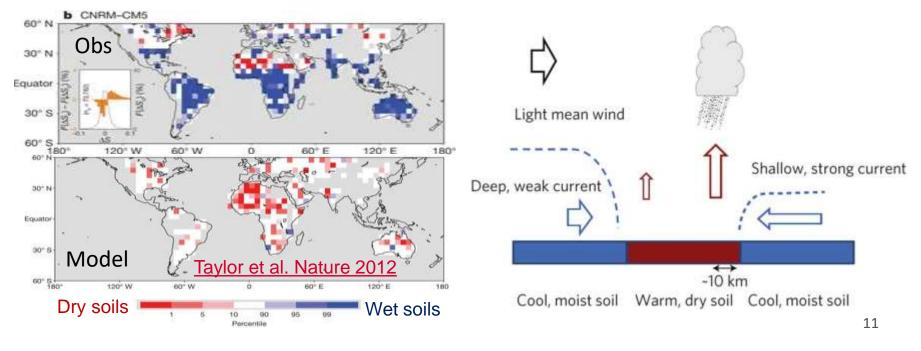


- Intensification and narrowing of tropical rain belt (e.g. Byrne et al. (2018) CCCR) •
- Weaker tropical circulation increases rainfall duration from slower TCs (e.g. Kossin (2018) • Nature + discussion) but reduces thermodynamic intensification of monsoon intensity/area plus reduced longitudinal contrast across Pacific
- Subtropical expansion different mechanisms in both hemispheres, not simple relationship • with drying, season dependent (e.g. Brogli et al. (2019) ERL summer Mediterranean drying attributed to land-ocean warming contrast and thermodynamic stratification, less certain shift in atmospheric circulation explain winter drying), regionally dependent (e.g. more intense Sahara heat low, northward shift, later more intense seasons Dong and Sutton (2015) Nature Clim; Dunning et al. 2018 J Clim.)
- Poleward migration of storm tracks; reduced low level Arctic-mid-latitude temperature • gradient (slower/slacker jet stream plausible but multiple competing mechanisms) but stronger upper level temperature gradient & evidence for stronger westerlies at lower latitudes implying shorter duration events (Dwyre & O'Gorman (2017) GRL but see also Kharaman et al. poster)
- Increased moisture transport into storm systems (TCs, ETCs/ARs, convective events/MCSs), • ITCZ/monsoons and Arctic; increased contrast between wet/dry weather events, seasons and year to year variability (fb)
- Local circulation shift effects on extreme precipitation uncertain but physical understanding • and storyline approach can provide policy-relevant information

#### **ROLE OF LAND SURFACE GRADIENTS**



- <u>Taylor et al. (2017) Nature</u>: Heating of Sahara by rising greenhouse gases intensifying Sahelian storms (MCS) through land-ocean warming contrasts rather than purely thermodynamics
- Soil moisture patterns determine location of convection (<u>Taylor et al. 2011 Nature</u> <u>Geosci.</u>) & these forcings and potential for feedback are not adequately captured by lower resolution simulations (<u>Taylor et al. 2013</u>; 2015 GRL)
- Chris Taylor didn't pay me for this slide (...yet) + lots of Christoph Schär's work.



LIMITLESS POTENTIAL | LIMITLESS OPPORTUNITIES | LIMITLESS IMPACT

## **SOME CONCLUSIONS/THOUGHTS...**



12

- Distinct mechanisms leading to extreme precipitation events (e.g. tropical cyclones, thunderstorms, mesoscale convective systems, atmospheric rivers, frontal rain with/without embedded convection, orographic vs surface forced events, stalled or consecutive weather systems,....)
- Storyline/pseudo global warming approaches beneficial in isolating important mechanisms and covering low probability, high impact events
- Local scaling of extreme precipitation with temperature/moisture is not directly relevant for climate change unless meteorology is accounted for and even then there can be regime shifts with climate change (e.g. frontal to frontal with embedded convection, unprecedented MCSs/TCs?)
- Large-scale circulation shifts including land surface feedbacks dominate/amplify regional water cycle changes in many regions but are least certain aspects of change leading to irreducible uncertainty at local level
- But combining evidence from observations, physical basis and detailed modelling can provide policy relevant information/starting point e.g.
- Heaviest rainfall events, where and when they occur, will intensify, close to 6%/°C rate
- Additional latent heating will dynamically invigorate some types of event (largest convection, cores of tropical cyclones) increasing this scaling above 6%/°C
- Flooding associated with the most intense events will become more severe, particularly for smaller catchments but drying of soil and changes in circulation will reduce flood frequency in some regions